Winnebago County Planning and Zoning Department

NOTICE OF PUBLIC HEARING PLANNING AND ZONING COMMITTEE September 26, 2023

TO WHOM IT MAY CONCERN:

The applicant(s) listed below has requested a Zoning Map Amendment which is regulated by the <u>Town/County Zoning Code</u>, Chapter 23. You are receiving this notice because this application or petition for action: 1. affects area in the immediate vicinity of property which you own; 2. requires your agency to be notified; 3. requires your Town to be notified; or 4. requires you, as the applicant, to be notified.

The Winnebago County Planning and Zoning Committee will be holding a public hearing on September 26, 2023 at 6:30 PM in Conference Room 120 of the County Administration Building located at 112 Otter Ave, Oshkosh, WI.

All interested persons wishing to be heard at the public hearing may appear in person or via Zoom using the meeting information below. A direct link to the Zoom Meeting is available on the Winnebago County Meetings and Agenda calendar on the above indicated date.

Zoom Meeting Information Link: https://www.co.winnebago.wi.us/planning-and-zoning/p-z-meeting-links

Additional Instructions can be found at: https://www.co.winnebago.wi.us/planning-and-zoning
For further detailed information concerning this notice, contact the Town Clerk or the Winnebago County Zoning office, where the application is available for viewing.

INFORMATION ON ZONING MAP AMENDMENT REQUEST

Application No.: 2023-ZC-6450

Applicant: E ST PIERRE

Agent: NONE

Location of Premises: 507 VASSAR LN

Tax Parcel No.: 010-0315-02

Legal Description: Being part of the W 1/2 of the SW 1/4 of Section 30, Township 20 North, Range 17

East, Town of Neenah, Winnebago County, Wisconsin.

Explanation: Applicant is requesting a zoning change from A-2 (General Agriculture) to R-1 (Rural

Residential) for the creation of two new parcels.

INITIAL STAFF REPORT

Sanitation: Existing; Private System

Overlays: Wetlands

Current Zoning: A-2 General Agriculture

Proposed Zoning: R-1 Rural Residential

Surrounding Zoning: North: A-2; South: R-1; East: R-2;R-1; West: R-1;

THE FOLLOWING INFORMATION HAS BEEN PROVIDED BY THE OWNER/APPLICANT

Describe present use(s): Single family residential.

Describe proposed use(s): Single family residential.

Describe the essential services for present and future use(s): Present - 507 lot 2 has street only. Proposed 507 lot 1 would like sewer.

Describe why the proposed use would be the highest and best use for the property: Single family home to be built on lot 1. wooded area will be maintained along with natural area for wildlife.

Describe the proposed use(s) compatibility with surrounding land use(s): Surround properties are R-1 residential and agricultural.

SECTION REFERENCE AND BASIS OF DECISION

23.7-5 Basis of Decision

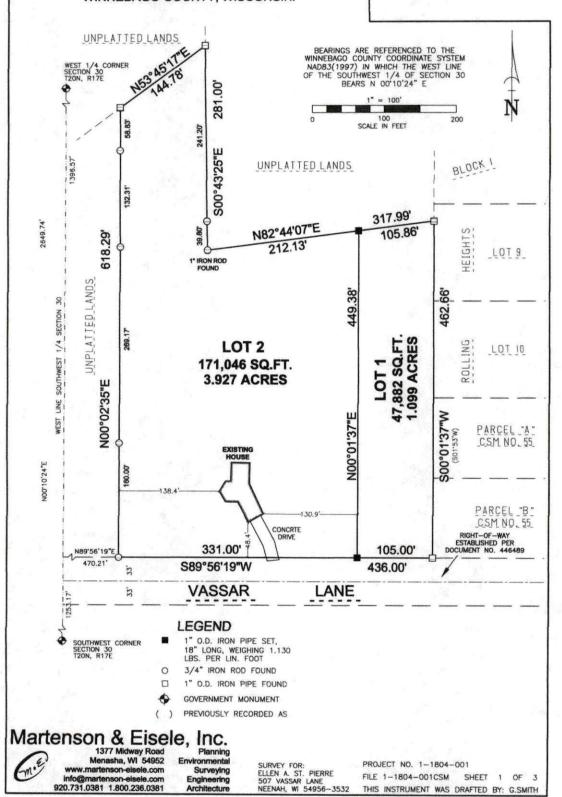
Zoning map amendment initiated by a property owner. If a proposed zoning map amendment is initiated by a property owner and would change the zoning classification of a parcel not classified as A-1, the Planning and Zoning Committee in making its recommendation and the Board of County Supervisors in making its decision shall consider the following factors:

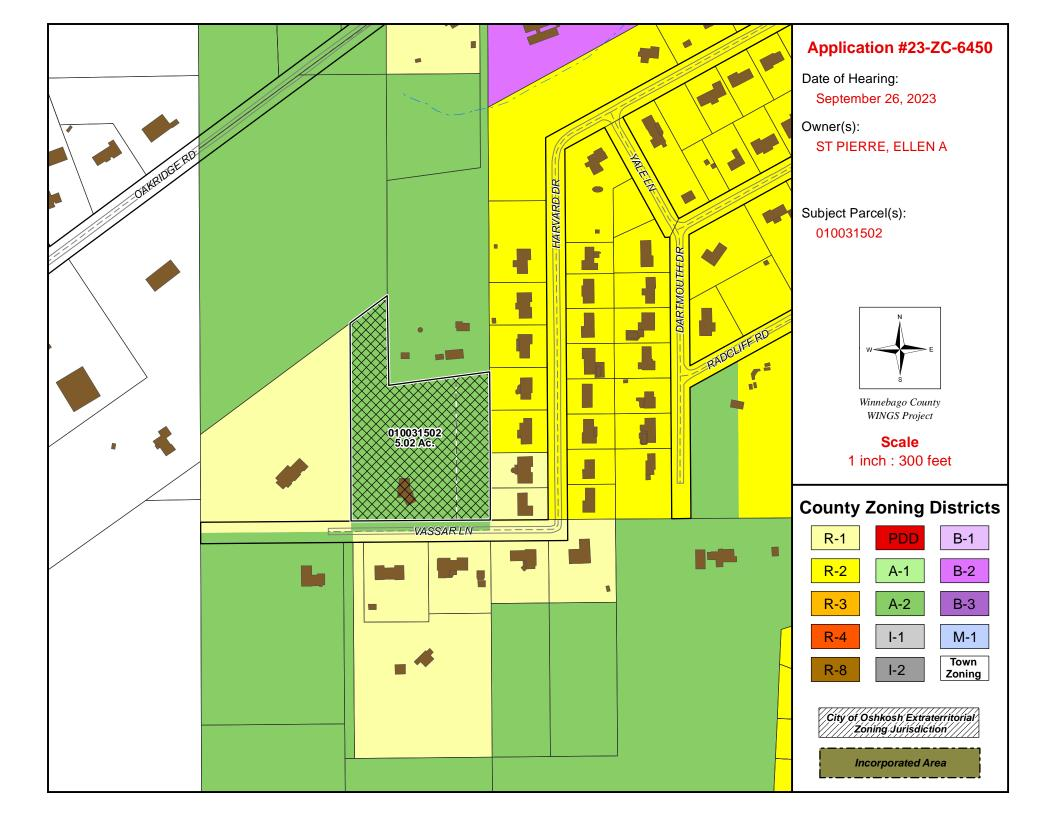
- (1) whether the amendment is consistent with the county's comprehensive plan, including any future land use maps or similar maps;
- (2) the extent to which the lot and structures on the subject property conform to the dimensional standards that apply to the proposed zoning district; and
- (3) any other factor not specifically or generally listed, but deemed appropriate by the committee or board given the particular circumstances.

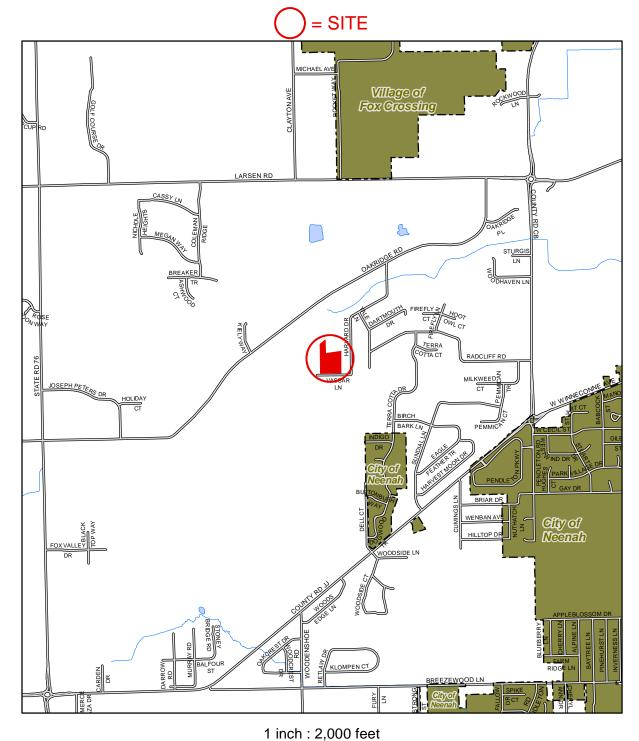
#31775

CERTIFIED SURVEY MAP NO. ______
PART OF THE WEST 1/2 OF THE SOUTHWEST 1/4 OF
SECTION THIRTY (30), TOWNSHIP TWENTY (20) NORTH,
RANGE SEVENTEEN (17) EAST, TOWN OF NEENAH,
WINNEBAGO COUNTY, WISCONSIN.

C. Rowe Log# 6308 2041NG-3344







Application #23-ZC-6450

Date of Hearing:

September 26, 2023

Owner(s):

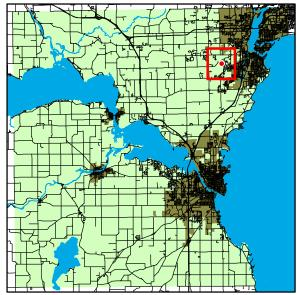
ST PIERRE, ELLEN A

Subject Parcel(s): 010031502



Winnebago County WINGS Project





WINNEBAGO COUNTY