02/22/22 Report No: 003

TO THE WINNEBAGO COUNTY BOARD SUPERVISORS

Your Planning and Zoning Committee begs leave to report:

WHEREAS, it has reviewed the Petition for Zoning Amendment 21-ZC-5990 filed with the County Clerk by:

Mike Scharpf et al, Town of Nekimi, and referred to the Planning and Zoning Committee on 12/21/21 and

WHEREAS, a Public Hearing was held on 01/25/22, pursuant to mailed and published notice as provided by as on the following:

PROPERTY	INFORMATION:
-----------------	--------------

PROPERTY INFORMATION:				
Owner(s) of Property: Mike Scharpf et al				
Agent(s): Chris Moua				
Location of Premises Affected: E of 1450 N Clay Rd				
Legal Description: Being part of Lot 3 of CSM-2399, located in the NW 1/4 of the SW 1/4 of Section 16, Township 17 North, Range 17 East, Town of Nekimi, Winnebago County, Wisconsin.				
Tax Parcel No.: 012-0273(p)				
Sewer: ⊠ Existing □ Required □ Municipal ⊠ Private System				
Overlay: Airport SWDD Shoreland Floodplain Microwave Wetlands				
WHEREAS, Applicant is requesting a rezoning to Applicant is requesting a Zoning Map Amendment from A-2 (General Agriculture District) to R-1 (Rural Residential District) for the creation of a new parcel., and WHEREAS, we did not receive a response from the Town of Nekimi. and WHEREAS, your Planning and Zoning Committee, being fully informed of the facts, and after full consideration of the matter, making the following findings: There was no response from the Town of Nekimi. There were no objections. Proposed use is compatible with adjacent lands. Zoning map amendment/zoning change is required as a condition of plat/CSM approval and will place development in appropriate zoning district. Findings were made in consideration of Section 23.7-5(b)(1),(2),&(3). NOW THEREFORE BE IT RESOLVED, that this committee hereby reports our findings for your consideration and is hereby recommending Approval by a vote of 5-0. AND BE IT FURTHER RESOLVED, by the Winnebago County Board of Supervisors, that the enclosed ordinance is hereby:				
ordinance is hereby: ADOPTED DENIED				

For the Planning and Zoning Committee

AMENDATORY ORDINANCE # 02/03/22

The Winnebago County Board of Supervisors do ordain Zoning Amendment # 2017-ZC-4170 as follows:

Being part of Lot 3 of CSM-2399, located in the NW 1/4 of the SW 1/4 of Section 16, Township 17 North, Range 17 East, Town of Nekimi, Winnebago County, Wisconsin

FROM:	A-2 (General Agriculture District)				
TO:	R-1 (Rural Residential)				
☐ Adopted☐ Denied this		, 20			
		Shiloh Ramos, Chairperson			
ATTEST: Susan T F	rtmer, Clerk				
Jujuii 1. L	itilier, cicri				
ΔPPR∩\/FI	D BY WINNEBAGO COUNTY EXECUTIVE THIS	DAY OF	2022.		
ATTROVE	D DT WINNEDAGO COONTT EXECUTIVE THIS	BAT OI	2022.		
		JON DOEMEL, COUNTY EXECUTIVE			

County Board Supervisory district: 32 KELLER

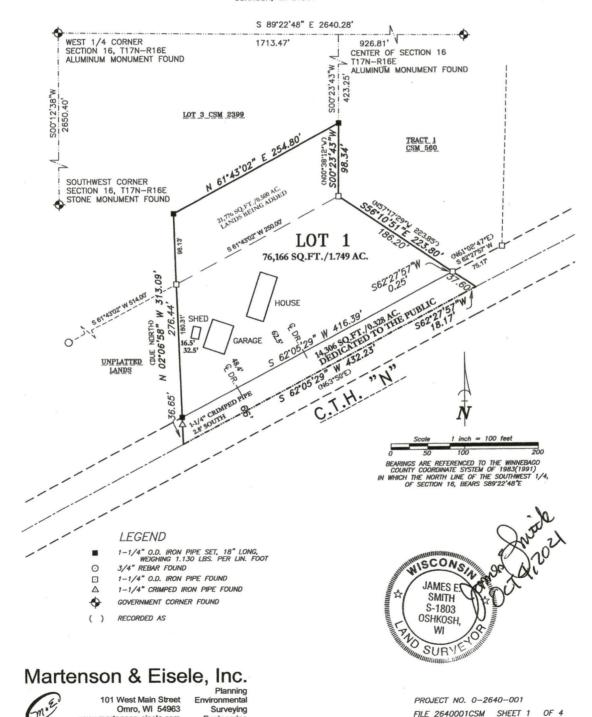
CERTIFIED SURVEY MAP NO.

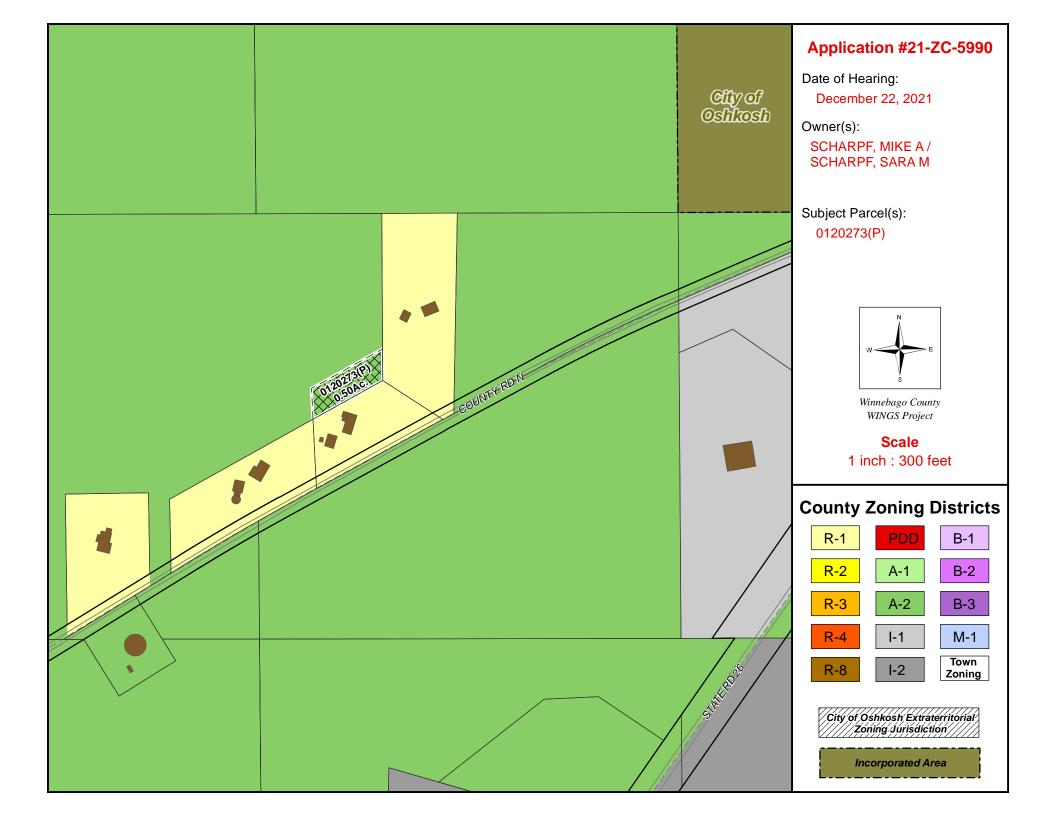
www.martenson-eisele.com P 920.685.6240 F 920.685.6340 Engineering Architecture

This instrument was drafted by: DSL

PART OF LOT 3 OF CERTIFIED SURVEY MAP 2399, BEING PART OF THE NORTHEAST 1/4 OF THE SOUTHWEST 1/4, AND PART OF THE NORTHEAST 1/4 OF THE SOUTHWEST 1/4, ALL IN SECTION 16, TOWNSHIP 17 NORTH, RANGE 16 EAST, TOWN OF NEKIMI, WINNEBAGO COUNTY, WISCONSIN.

SURVEY FOR: CHRIS MOUA 3972 C.T.H. "N" OSHKOSH, WI 54904





= SITE City of Oshkosh COUNTY RD N FISK AVE PICKETT RE NEKIMI AVE NEKIMI AVE 1 inch: 2,000 feet

Application #21-ZC-5990

Date of Hearing:

December 22, 2021

Owner(s):

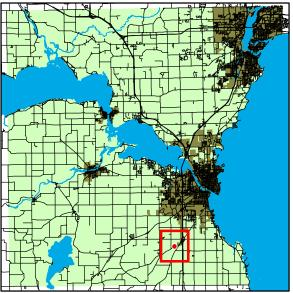
SCHARPF, MIKE A / SCHARPF, SARA M

Subject Parcel(s): 0120273(P)



Winnebago County WINGS Project





WINNEBAGO COUNTY