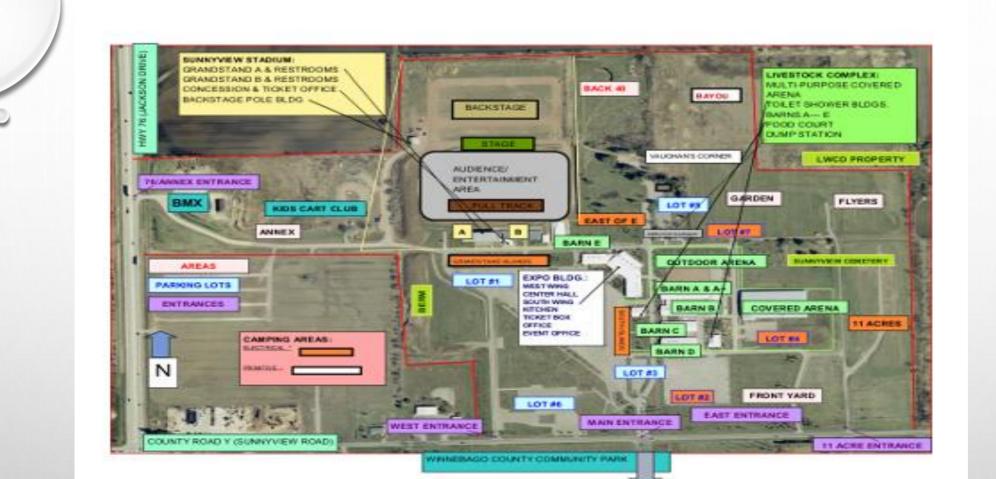
SUNNYVIEW EXPO CENTER

EAST CAMPUS INFRASTRUCTURE IMPROVEMENTS

JANUARY 7, 2020 & JANUARY 5, 2021



MAP OF EXPO GROUNDS

AREAS INDENTIFIED AS PER ABOVE

SUNNYVIEW EXPO CENTER DRAINAGE NEEDS CURRENT ISSUES AND SOLUTIONS TO A DECADES LONG PROBLEM

POOLING, PUDDLING & FLOODING CAN LEAD TO DANGEROUS SITUATIONS



BOTH THE GROUNDS ITSELF AND EVENTS ARE ADVERSELY EFFECTED














THE EFFECTS ARE FELT DOWNSTREAM AT THE COMMUNITY PARK AS THE COMMUNITY PARK TAKES THE BULK OF THE EXPO STORM WATER







DOG PARK

WATER FLOWS FROM EXPO THROUGH
PARK

BALL DIAMONDS

WATER CONTINUES SOUTH

MAIN ENTRANCE CTY Y



THE SOLUTION



EXPAND AND ADD
RETENTION/DETENTION
PONDS

POND SOUTH OF COVERED ARENA HAS
BEEN ENLARGED TWICE



ADD HARD SURFACE PARKING

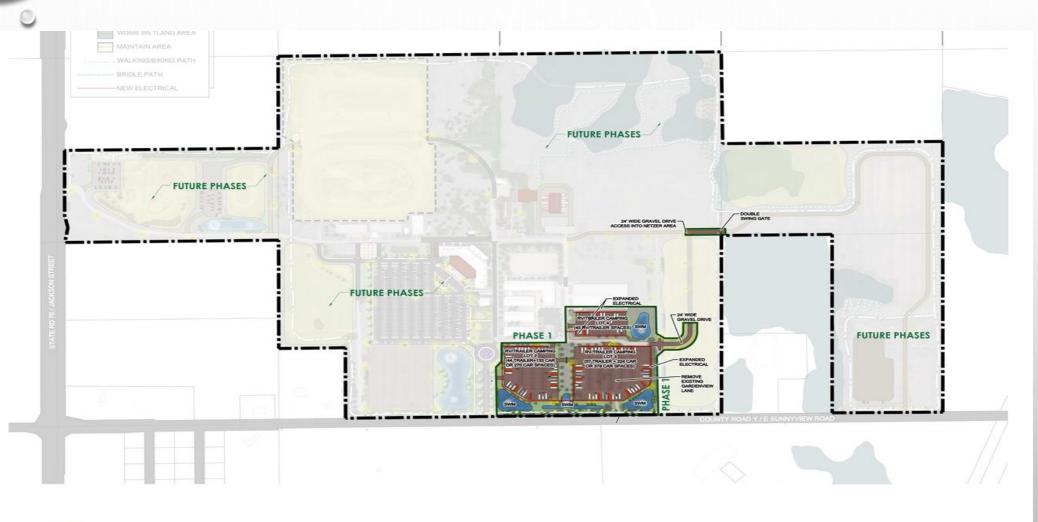
GRAVEL AND ASPHALT



PROVIDE ADDITIONAL ROADWAY AND WALKWAY PAVING

AVERTS TURF DAMAGE

PHASE 1: EXPO WEST CAMPUS IMPROVEMENTS









PHASE 1: EXPO EAST CAMPUS IMPROVEMENTS

PRELIMINARY COST ESTIMATE

Winnebago County Parks Department Oshkosh, WI October 19, 2020 Sunnyview Exposition Center Master Plan



Rettler Project No.: 19.004

| 1. | RV/TRAILER CAMPING LOT 2 | \$334,6 |
|----|---|---------|
| 2. | RV/TRAILER CAMPING LOT 3 | \$594,3 |
| 3. | RV/TRAILER CAMPING LOT 4 (BY COVERED ARENA) | \$205,5 |
| 4. | ELECTRICAL SERVICE EXPANSION | \$273,7 |
| 5. | 24' WIDE DRIVE ACCESS INTO NETZER AREA | \$39,6 |
| 6. | 24' WIDE DRIVE ACCESS INTO 11 ACRE AREA | \$41,5 |
| 7. | SITE-WIDE SECURITY ALLOWANCE | \$140,0 |
| 8. | WETLAND DELINEATION ALLOWANCE (ENTIRE SITE)(MISC) | \$7,0 |