RESOLUTION

To The Board of Supervisors of Winnebago County, Wisconsin:

AMENDATORY ORDINANCE 08/04/20

WHEREAS, it is desirable to amend the Zoning Map of the TOWN OF CLAYTON in accordance with the petition of RICHARD AND JUDY CHRISTIANSON and

WHEREAS, said request is in compliance with the adopted Winnebago County Land Use Plan.

NOW, THEREFORE, the County Board of Supervisors of Winnebago County do ordain that the Zoning Ordinance and the Zoning Map of the TOWN OF CLAYTON, be and the same, are amended to provide that the attached described property be changed from the classification of **A-2** (**General Agricultural District**) of said ordinance, which it now and heretofore had, to the zoned district of **R-1** (**Rural Residential District**).

AND BE IT FURTHER RESOLVED, by the Winnebago County Board of Supervisors, that the enclosed Ordinance is hereby ADOPTED OR DENIED.
County Board Supervisor (Town of Clayton)
PARCEL NO: 006-0519-03 ; FROM A-2 TO R-1
COUNTY DISCLAIMER:
County Board approval does not include any responsibility for County liability for the legality or effectiveness of the Town Zoning Amendment or the Town Zoning Ordinance.
APPROVED BY WINNEBAGO COUNTY EXECUTIVE THIS DAY OF 2020.
Mark Harris

County Board Supervisory district 30 - Farrey

OSHKOSH (920) 232-3344 FOX CITIES (920) 727-2880 FAX (920) 232-3347

zoningdepartment@co.winnebago.wi.us



Zoning Department

The Wave of the Future

MEMO FOR P & Z MEETING AGENDA OF JULY 10, 2020

TO: Planning & Zoning Committee

FM: Zoning Administrator CAK

RE: Review of Town Zoning Changes

 Daniel Schneider - Town Zoning Change (Tax ID No: 028-0178) – Town of Winchester.

The town zoning change for Town of Winchester is consistent with Winnebago County's Future Land Use Plan. The Town of Winchester approved the zoning change from A-2 (General Agricultural District) to R-1 (Rural Residential District) and Winnebago County's land use plan shows future land use as Agricultural and Residential.

RECOMMENDATION: Approve a motion to forward zone change to County Board for action. Approved 5-0

2. Primitive Gatherings, Anchor Point Properties, LLC Lisa Bongean - Town Zoning Change (Tax ID No: 028-0433-01) – Town of Winchester.

The town zoning change for Primitive Gatherings, Anchor Point Properties and LLC Lisa Bongean is consistent with Winnebago County's Land Use Plan. The Town of Winchester approved the zoning change from A-2 (General Agricultural District) to B-3 (General Business District) and Winnebago County's land use plan shows future land use as Non-Residential.

RECOMMENDATION: Approve a motion to forward zone change to County Board for action. Approved 5-0

3. Richard and Judy Christianson - Town Zoning Change (Tax ID No: 006-0519-03) – Town of Clayton.

The town zoning change for Richard and Judy Christianson is consistent with Winnebago County's Land Use Plan. The Town of Clayton approved the zoning change from A-2 (General Agricultural District) to R-1 (Rural Residential District)

and Winnebago County's land use plan shows future land use as Agricultural and Residential.

RECOMMENDATION: Approve a motion to forward zone change to County Board for action. Approved 5-0

4. Big Ring Property LLC - Town Zoning Change (Tax ID No: 006-0006-10) – Town of Clayton.

The town zoning change for Big Ring Property LLC is consistent with Winnebago County's Land Use Plan. The Town of Clayton approved the zoning change from A-2 (General Agricultural District) to B-1 (Local Service District) and the Town of Clayton's land use plan (Winnebago County adopts town plans) shows future land use as Planned Business Unit Development.

RECOMMENDATION: Approve a motion to forward zone change to County Board for action. Approved 5-0

A-2 (General Agricultural) to R-1 (Rural Residential) FLU: Ag (Rural

TOWN OF CLAYTON

ORDINANCE 2020-Z002 AN ORDINANCE TO AMEND THE OFFICIAL TOWN OF CLAYTON ZONING ORDINANCE MAP

- WHEREAS, one or more applications for amendments to the Map of the Town of Clayton Zoning Code of Ordinances have been filed with the Town Clerk as described herein; and
- WHEREAS, following the requisite Notices and Public Hearings the proposed amendments have been reviewed and recommended to the Town Board by the Town's Plan Commission; and
- WHEREAS, the applications for amendments to the Map of the Town of Clayton Zoning Code of Ordinances does comply with both the Town's existing land use and future land use elements of the CY 2015/16 update to the Town's Comprehensive Plan; and
- WHEREAS, all other procedural requirements have been met for purposes of consideration of the amendment(s) as provided in Section 7 of the Town of Clayton Zoning Code of Ordinances; and
- NOW, THEREFORE BE IT ORDAINED THAT, the Town Board of the Town of Clayton, County of Winnebago, State of Wisconsin, pursuant to Article 7 of the Town of Clayton Zoning Code of Ordinances, hereby adopts the following Amendment(s) to the Map of the Town's Zoning Code of Ordinances:

Section 1: The Official Zoning Map of the Town of Clayton is amended as follows:

Property Owner:

Richard and Judy Christianson, PO Box 56, Larsen, WI 54947

Legal description of property:

For property located south of Grandview Road and specifically described as Part of Tax ID# 006-0519-03 being a part of Section 19, Township 20 North, Range 16 East, Town of Clayton, County of Winnebago, State of Wisconsin.

The above described property is hereby rezoned from:

The application is to re-zone the property from A-2 (General Agricultural District) to R-1 (Rural Residential District)

Section 2: This Ordinance shall be submitted to the Winnebago County Board for approval. This amendment to the Town of Clayton Zoning Code of Ordinances shall be effective upon approval by the Winnebago County Board.

Adopted this 17 th , day of June 2020	
Vote: Yes: 5 No: Abs	tain: Absent:
0	ATTEST:
Varsell Delen	- Salle Start
Russell D. Geise, Chair	Holly Stevens, Town Clerk

8 6 0 5 4 1 9 Tx:4447203

CERTIFIED SURVEY MAP NO. 7626

BEING ALL OF LOT 1 OF CERTIFIED SURVEY MAP NUMBER 2294
RECORDED AS DOCUMENT NUMBER 759580 AND PART OF LOT 2 OF
CERTIFIED SURVEY MAP NUMBER 5965 RECORDED AS DOCUMENT
NUMBER 1410604, ALL LOCATED IN THE NORTHEAST 1/4 OF THE
SOUTHEAST 1/4 AND THE NORTHWEST 1/4 OF THE SOUTHEAST 1/4
OF SECTION 19, TOWNSHIP 20 NORTH, RANGE 16 EAST, TOWN OF
CLAYTON, WINNEBAGO COUNTY, WISCONSIN.

DOC# 1819881

NATALIE STROHMEYER

REGISTER OF DEEDS

WINNEBAGO COUNTY, WI

RECORDED ON:

06/18/2020 02:55 PM

RECORDING FEE: 30.00

PAGES: 4

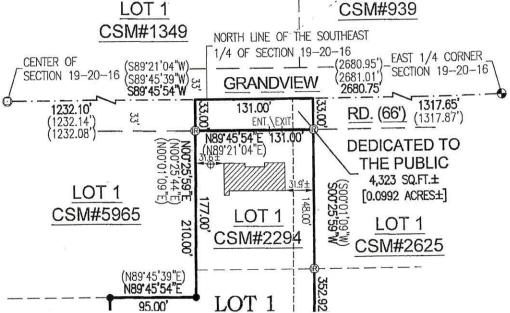
NOTE:

THE LOT(S) CREATED IN THIS CERTIFIED SURVEY MAP ARE ADJACENT TO PROPERTY THAT, AS OF THE DATE OF THIS DOCUMENT, ARE BEING USED FOR AGRICULTURAL PURPOSES. SOME INDIVIDUALS BELIEVE THAT THE ACTIVITIES ASSOCIATED WITH THE AGRICULTURAL USE CONSTITUTE A NUISANCE OR CONFLICT WITH THEIR QUIET ENJOYMENT OF THEIR PROPERTY. THIS STATEMENT IS INTENDED TO PROVIDE THIRD PARTIES WITH NOTICE THAT AGRICULTURAL ACTIVITIES MAY EXIST ON THE ADJACENT PROPERTY.

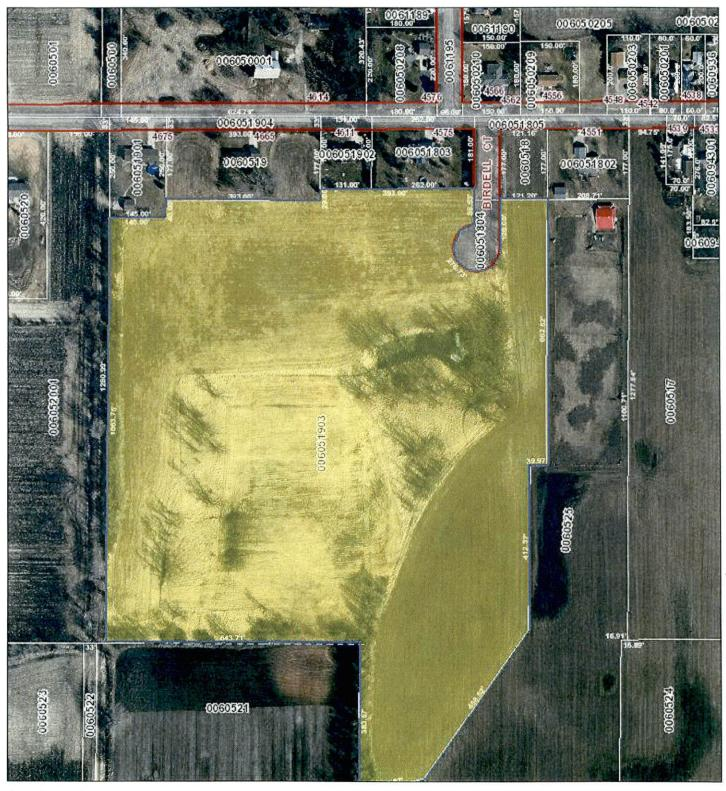
OWNERS OF RECORD: DORIS E. & LYLE J. SCHWARTZ TAX PARCEL NO: 006051902

JUDY A. & RICHARD L. CHRISTIANSON TAX PARCEL NO: 006051903

LOT 1 CSM#939



Christianson Site Map



June 23, 2020


Municipal Boundary
Street Centerline
Road ROW
Tax Parcel Boundary (white)
Tax Parcel Boundary

Road ROW area

Physical Addresses

Navigable Waterways

- Navigable Permanent (unchecked)
- Navigable Intermittent (unchecked)
- -- Navigable Stream (unchecked)
- Navigable Permanent (checked)
- Navigable Intermittent (checked)
- -- Navigable Stream (checked)



Winnebago County GIS Imagery Date: March, 2015

Christianson Rezoning Map









Wednesday, June 24, 2020

County Zoning Office Attn: Cary A. Rowe 112 Otter Avenue Oshkosh, WI 54901

Re: Town Board approved amendment to the Town's Zoning Code of Ordinances Map.

Mr. Cary A. Rowe:

Enclosed please find the material relative to the following amendment(s) to the Zoning Code of Ordinances, Zoning Map in the Town of Clayton:

Re-zoning Application form submitted by Richard and Judy Christianson, PO Box 56, Larsen, WI 54947 for property located south of Grandview Road and specifically described as part of Tax ID # 006-0519-03 located in the Northeast ¼ of the Southeast ¼ and the Northwest ¼ of the Southeast ¼ of Section 19, Township 20 North, Range 16 East, Town of Clayton, County of Winnebago, State of Wisconsin.

The Application is to re-zone the property from A-2 (general Agricultural District) to R-1 (Rural Residential).

Should you have any questions relative to this request please feel free to call or E-mail me.

Sincerely,

Tori Straw

Town Administrator

CC County Clerk, Sue Ertmer